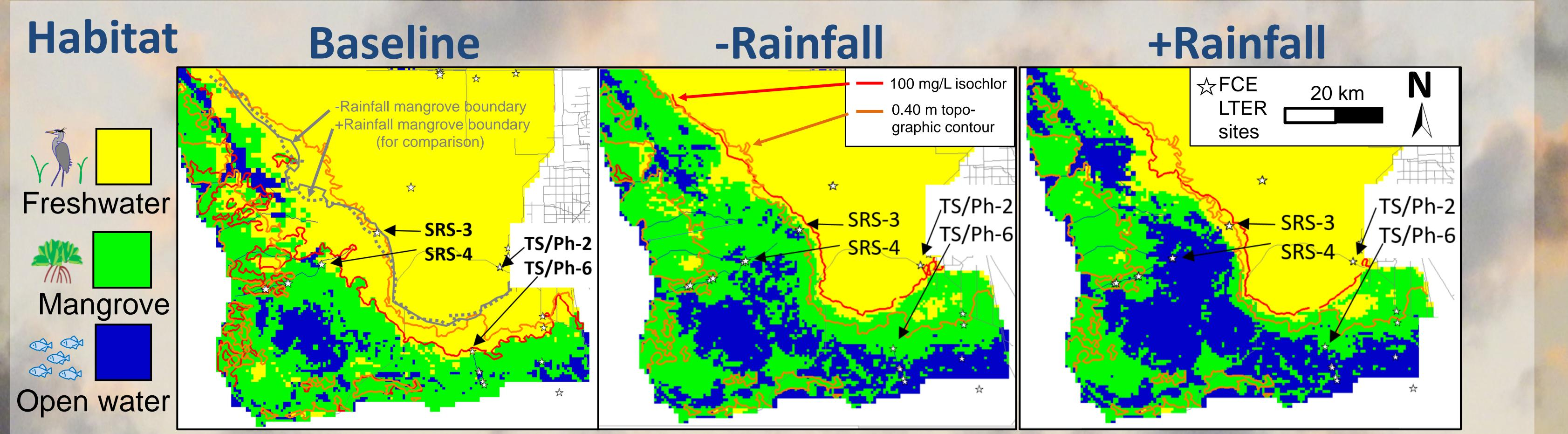
# **Can the Everglades survive climate change?**

# **Beyond Inundation: Climate scenarios modeling** using Everglades Landscape Model

Dr. Hilary Flower<sup>1</sup>, Dr. Mark Rains<sup>1</sup>, Dr. Carl Fitz<sup>1,2</sup> <sup>1</sup>School of Geosciences, University of South Florida, Tampa, FL <sup>2</sup>Ecolandmod, Inc., Fort Pierce, FL

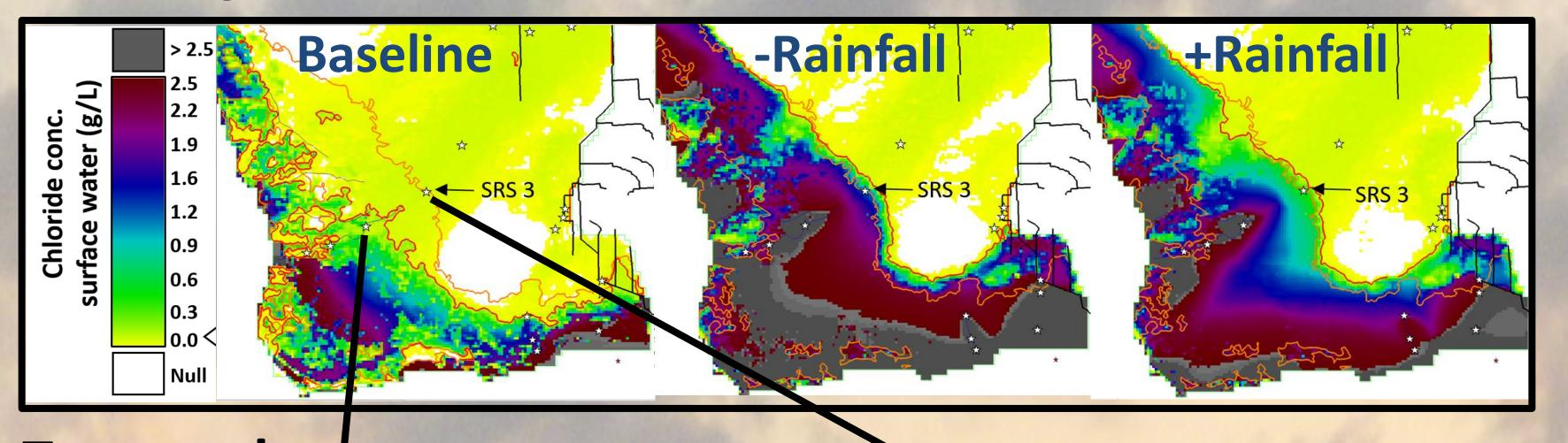


Increased rainfall increased the risk of open water in the marine-influenced zone due to water depths that inhibited mangrove establishment.

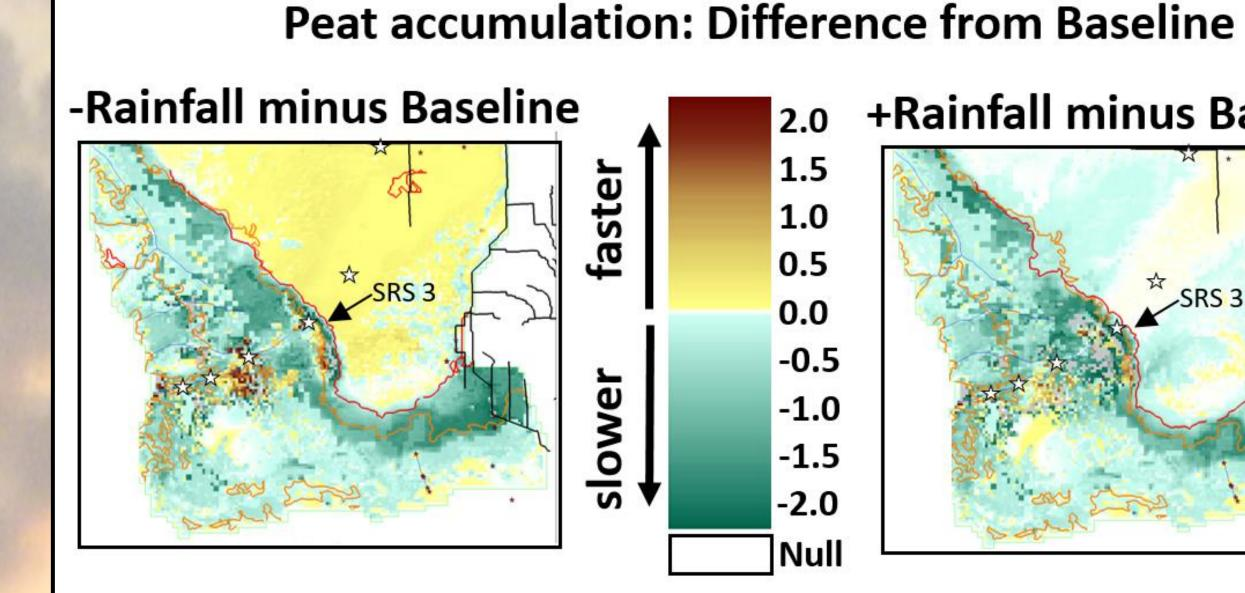
Significant mangroves drowned along northern Florida Bay in both climate change scenarios due to sea level rise.

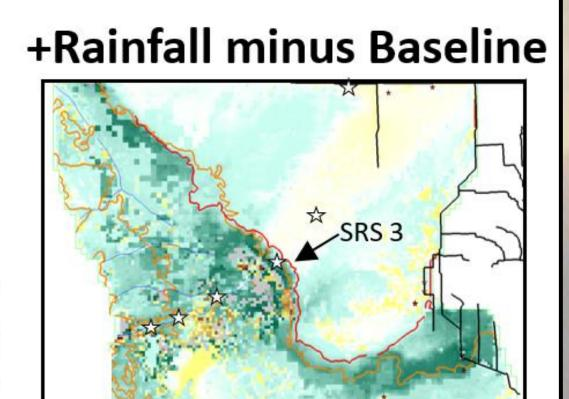
Even very low salinity matters: As little as 100 mg/L chloride concentration strongly affected peat accumulation and phosphorus concentration in the surface water. Marine influence migrated up to 15 km inland in both scenarios; inland boundary was only slightly affected by rainfall scenario.

#### **Salinity Pattern: Rainfall matters**

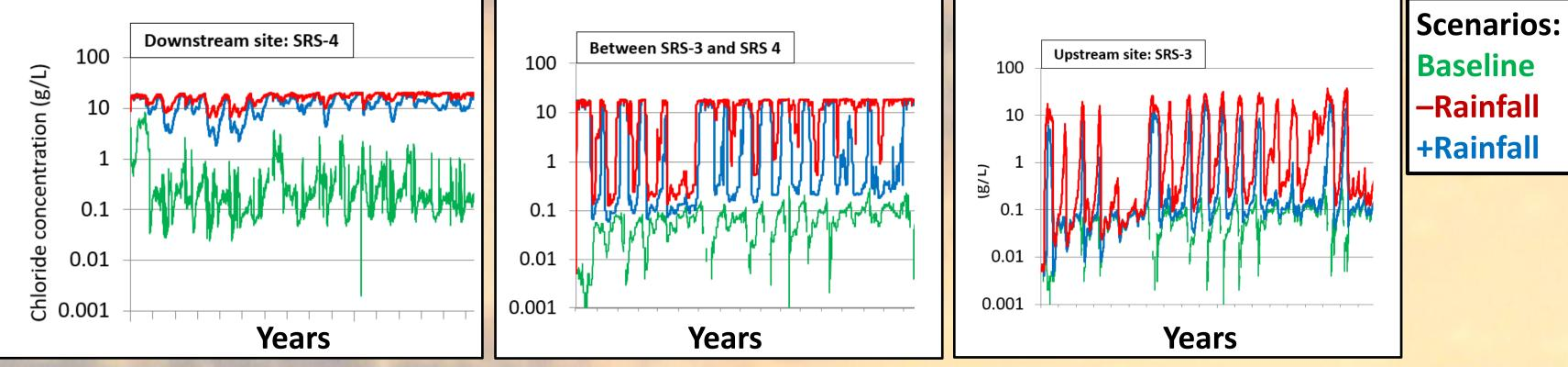


## **Peat Accumulation Rate:**





#### Temporal





Peat accumulation slowed across the new marine-influenced zone in both climate change scenarios; in the freshwater remnant it increased slightly with -Rainfall

Peat accretion dynamics need to be better understood to predict ecosystem response to deeper water caused by sea level rise and increased freshwater

Increased rainfall of 10% provided significant benefits to the spatial and temporal salinity regime within the marine-influenced zone, providing a more gradual and natural adjustment for at-risk flora and fauna.

### **Objective: Screening-level analysis for planning**

1- What ecological responses may occur in the southern Everglades under a "mid-range" estimate of future sea level rise? 2- How may changes in rainfall, temperature, and evapotranspiration interact with sea level rise to alter the vulnerability or resilience of this iconic coastal wetland?





References (1) Flower, H., Rains, M., Fitz, H.C. in review, Visioning the Future: Scenarios Modeling of the Florida Coastal Everglades; (2) Fitz, H. C. and R. Paudel. 2012. Documentation of the Everglades Landscape Model: ELM v2.8.4. Ft. Lauderdale Research and Education Center, IFAS, University of Florida, Ft. Lauderdale, FL, 364 pages. (3) Obeysekera, J., Barnes, J., Nungesser, M., 2015. Climate sensitivity runs and regional hydrologic modeling for predicting the response of the greater Florida Everglades ecosystem to climate change. Environmental management 55, 749-762. (4) Obeysekera, J., Irizarry, M., Park, J., Barnes, J., Dessalegne, T., 2011. Climate change and its implications for water resources management in south Florida. Stochastic Environmental Research and Risk Assessment 25, 495-516.

**Acknowledgements:** We thank Dr. Obeysekara and Jenifer **Barnes** of South Florida Water Management District for providing climate

change scenarios and water levels.

